

The Fate of Man-made Radionuclides in a Semi-Enclosed Basin

Silva, Danilo A.¹, Dottori, Marcelo² & Castro, Belmiro M.³ Oceanographic Institute of the University of São Paulo ¹danilo2.silva@usp.br; ²mdottori@usp.br; ³bmcastro@usp.br



Introduction

In a global scale, water reservoirs are used to dump material from power plants and industries, where the biggest impact occur in areas with low circulation and water exchange with open ocean. In the context of nuclear power plants, 96% are installed closest to water bodies, using this waters in the cooling system. In Brazil, there is two nuclear power plants in operation, located in the Almirante Alvaro Alberto Central Nuclear (AAACN), that captures and discharge water in the Ilha Grande Bay (Figure 1), region with great touristic, social and environmental importance.

Understanding the circulation patterns in this region is important to avaliate how the nuclear material will disperse supporting the stakeholders, in the case of a nuclear leakage, such as the one occurred in Fukushima, in 2011.

Mean Current Generated by Wind (Experiments I and II) and Tidal Components (Experiment III)

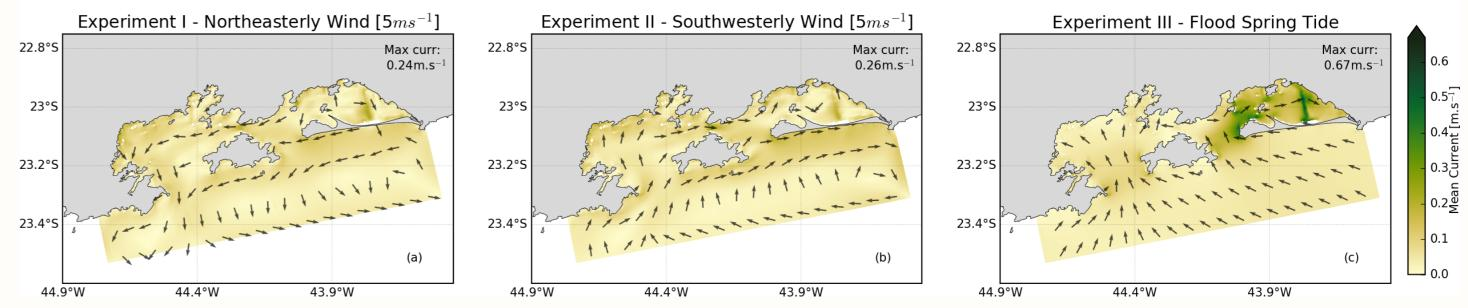


Figure 3 : Mean current no Experiments I, II and III. Panels (a) and (b) represent the current in the last instant modelled and panel (c) represent the flooding spring tides.

In Experiments V and VI all variables are used (tide, wind and fluvial discharge), with variable winds based on typical values, like in Experiments I and II, respectively. In these scenarios, we identify that southwesterly winds induce the strongest surface currents, with

This study aims to investigate how wind and tide force the dispersion of these radioactive material in the estuary system and what regions will be affect with greater impact.

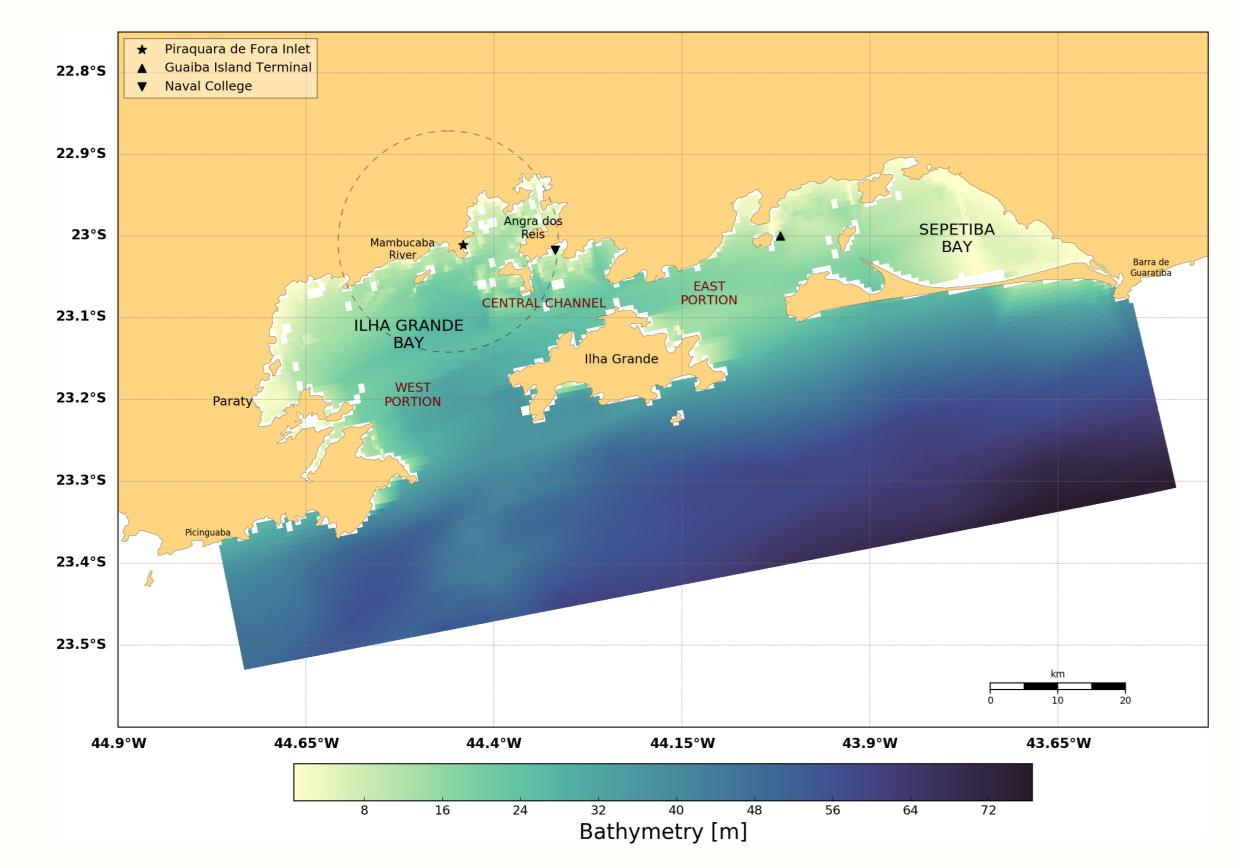


Figure 1 : The Ilha Grande and Sepetiba Bay domain used for ECOM model runs, showing bathymetry in meters. Several sites that are discussed in the paper are shown.

mean values of 0.43 m.s⁻¹ (Figure 4.a and 4.b). Despite the influence of the tides in more intense currents, the surface current direction will be controlled by the direction of the wind (Figure 4.c and 4.d), consequenty, controlling the direction of the radioactive material dispersion. The tide, in this case, will be the main mechanism acting on mixing of radioactive the material.

Mean Surface Current (above) and Integrated Concentration of Tritium After 40 Days (below) in Experiments IV (left) and V (right)

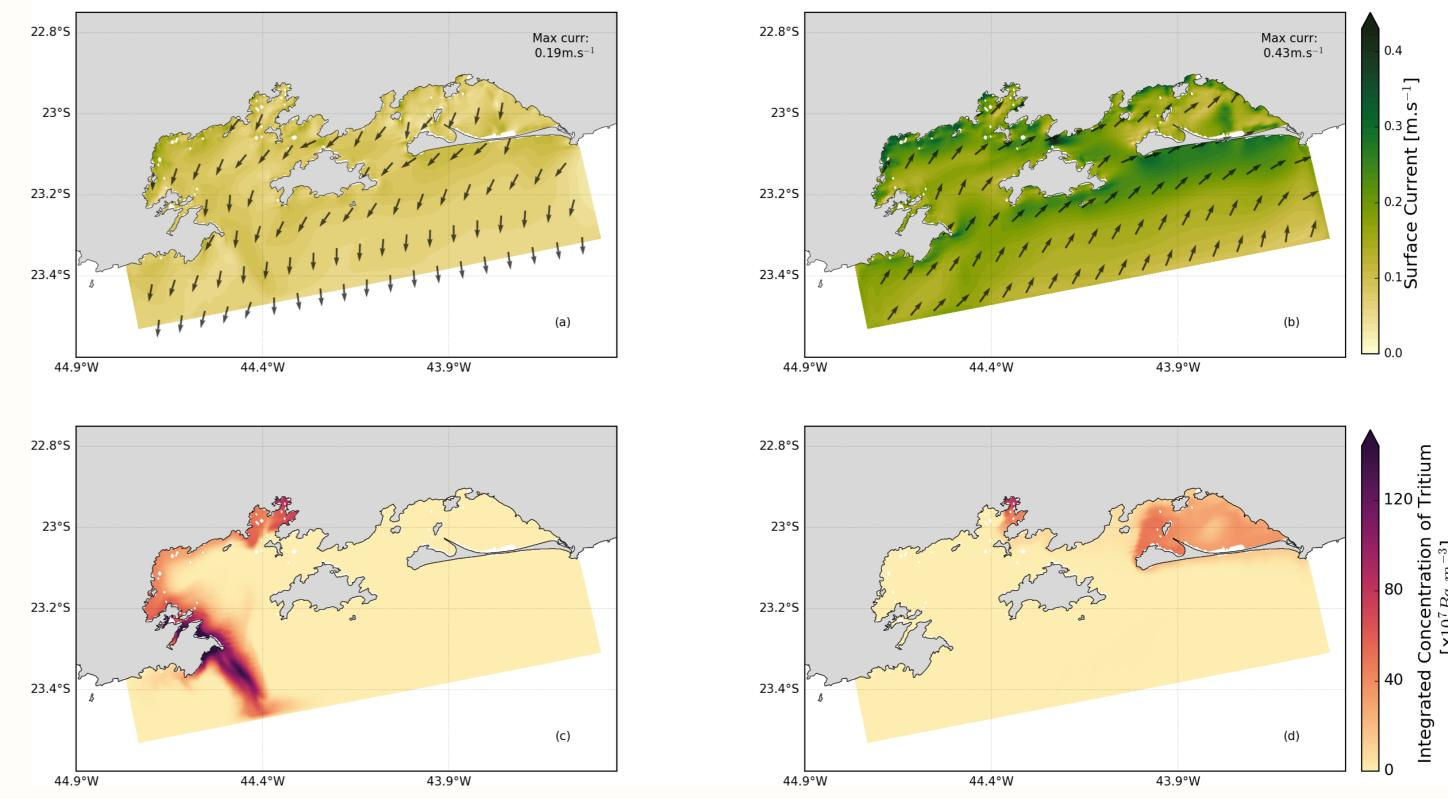


Figure 4 : Mean surface current on the upper panels and integrated dispersion on the inferior panels.

Methods

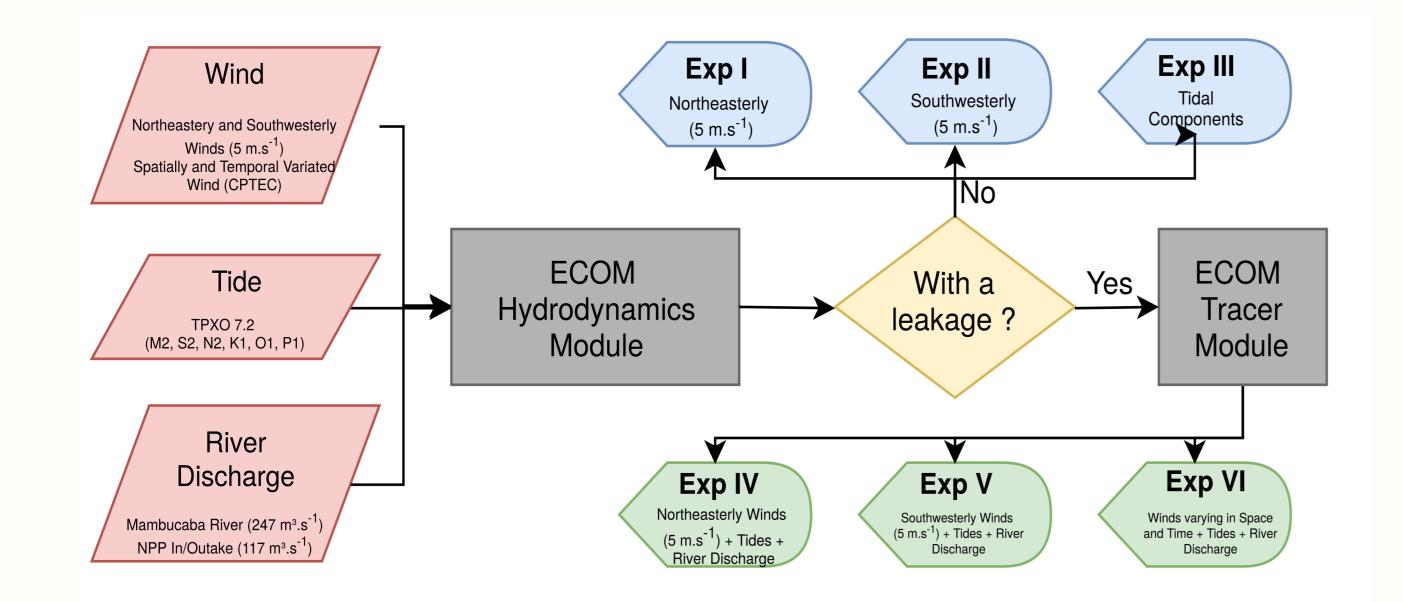


Figure 2 : Method applied in this work, where red boxes represent all input data, black boxes indicate the modules from ECOM, blue boxes represent the experiments used to analyze the influece of each forcing and green boxes represent the experiments used to analyze the dispersion.

Results and Discussions

Dispersion in a Scenario Under Closest to Real Conditions

A simulation using real wind inputs shoewd that the radioactive material is transported to the east, reaching areas with more intense currents and, consequently, with a greater mixing of the pollutant. Locally, the material will stay in the northwest of Angra dos Reis, region where the higher concentrations in the surface sediment are found, corroborating with the information obtained through the hydrodynamics modelling.

Final Surface Concentration of Tritium After 30 Days of a Nuclear Leakage

, 60 ^{€−}

Concentration of Tritium (x $10^7 Bq. m$

Durface (

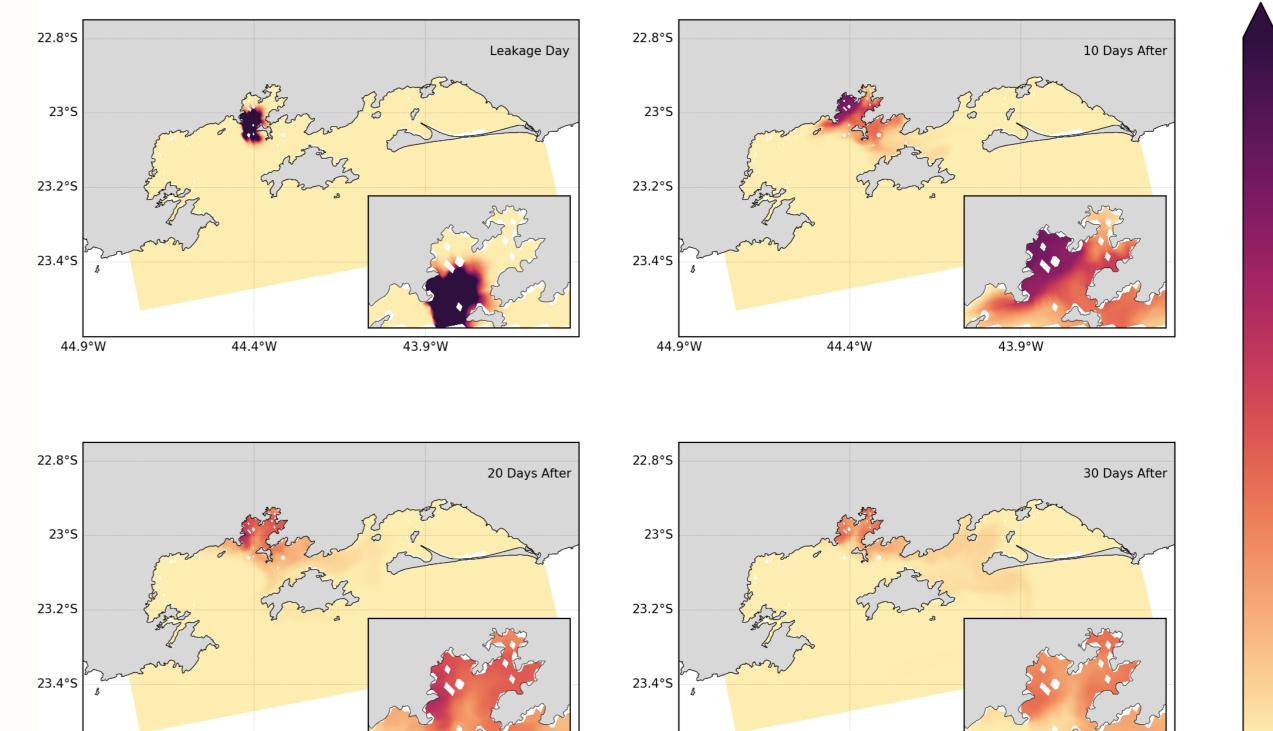




Figure 5 : Temporal evolution of the radioactive material under spatial and temporal wind variations.

Wind v. Tide: Surface Circulation

It was observed an intense eastward current in central channel in Experiment I, with northeasterly winds, associated to the South America Subtropical High, reaching velocities close to 0.25 m.s^{-1} , while in Experiment II, with winds associated to Frontal Systems passage, such currents reach a maximum of 0.23 m.s^{-1} , with a westward direction. The difference between these two experiments, considering the same wind intensity, may be caused by the open area available for southwesterly wind to act. Finally, Experimet III, only with tides from TPXO 7.2, presented the highest velocities, concentrated in the eastern region of the domain, with maximum velocities of 0.6 m.s^{-1} during flood spring tide.

Conclusions

- Wind controls direction;
- Tide controls the mixing;
- In real wind and tide condition, the plume evolves to regions with more intense currents;
- The most impacted region is Angra dos Reis, followed by Central Channel and Mambucada River and
- The East Portion is the main area of mixing.